

THE IAFC'S MUTUALAIDNET

Do you know where your State's Fire /EMS Resources are?





WHAT'S MUTUALAIDNET?

Mutual Aid Net







 MutualAidNet is a statewide resource database and dispatch system used to catalog, locate and deploy the closest and most appropriate resources.

 A system that is accessible to all Department/Agencies that are involved





 Created by Ohio Department of Public Safety and the Ohio Fire Chiefs Association

 The code was given to IAFC and turned into MutualAidNet.





- Work with a group of 4 States
- MutualAidNet Coordinator works directly with each State to collect and format initial data
- Work with 1-2 individuals selected by the State's Fire Chiefs' Association, or Fire Marshal's Office





- 2-Representatives from each State attends a 1-1/2 day for initial training
- State given access to their own program during the training





Pilot States

- Florida
- Georgia
- Tennessee
- Michigan

(March 2012)









Group-2

- Alaska
- Missouri
- Utah
- Wisconsin

(June 2012)









Group-3

- Indiana
- Kansas
- Ohio
- Pennsylvania
- Washington

(August 2012)





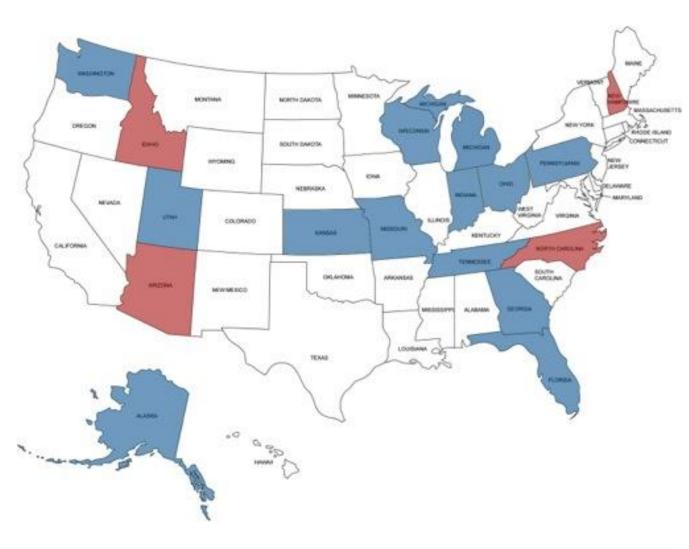




Group-4

- Arizona
- Idaho
- New Hampshire
- North Carolina

(May 2013)







- USFA- National Firefighter Deployment Strategy (NFDS)
 - Moved into their own program Jan 2013
- Virginia
 - Transitioning to MutualAidNet over the next couple of months
 - Focusing on tracking and deploying specialty Teams





COLLECTIVE DATA (18 STATES)

- Dept/Agencies: 9,640
- Contacts/Users: 4,978
- Resources: 39,568

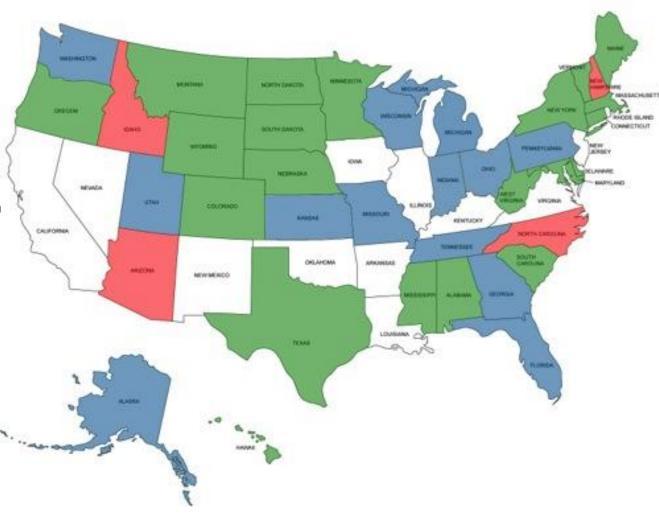


Interested (21)

- Alabama
- Colorado
- Connecticut
- Delaware
- Hawaii
- Maine
- Maryland
- Massachusetts •
- Minnesota
- Mississippi
- Montana

- Nebraska
- **New York**
- North Dakota
- Oregon
- South Carolina
- South Dakota
- Texas
- Vermont
- West Virginia

 - Wyoming







- Statewide list of all typed resources
- Searchable by State's hierarchy
 - Region/Division
 - County
 - Department/Agency





Pre-Defined Strike Teams and Task Forces





- Tracks Resources marked as available for EMAC deployment by Department/Agency
 - Can Support State's EMAC resource management process

(EMAC resources formally controlled by State Emergency Management Agency)





- Mission Ready Packages (MRP)
 - Completed in advance
 - Attached to each Strike Team/Task Force
 - Easily viewed during requesting process

(EMAC resources formally controlled by State Emergency Management Agency)





- Supports the deployment of resources outside the state
 - Staging area addressing outside State
 - Estimates distance from assisting Dept/Agency to Staging Area Address





Unique Hierarchies by States

- Each State can set up MutualAidNet to meet their needs
- No Common hierarchy shared by all States
- Different number of levels







ALASKA

- 7-Regions
- 12-Counties





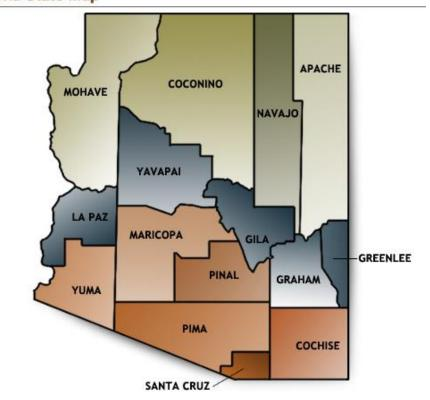




ARIZONA

• 15-Counties

Arizona State Map



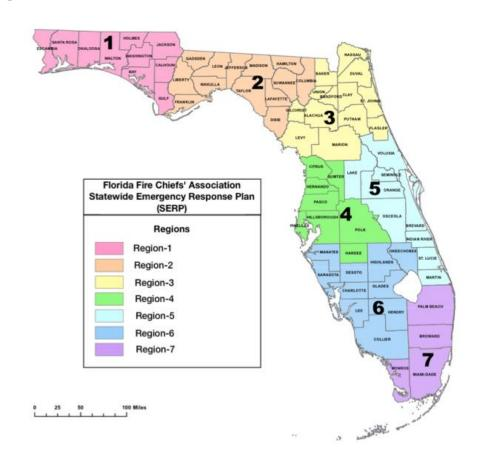






FLORIDA

- 7-Regions
- 67-Counties

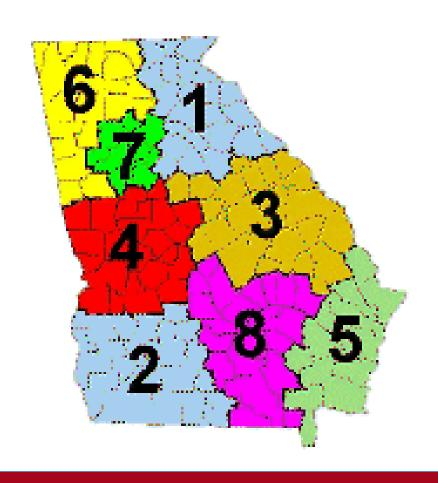






GEORGIA

- 3-Zones
- 8-Areas
- 43-Districts
- 159- Counties

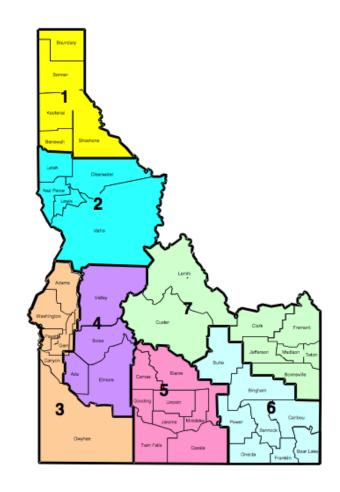






IDAHO

- 7-Districts
- 44-Counties







INDIANA

- 10-Districts
- 92-Counties





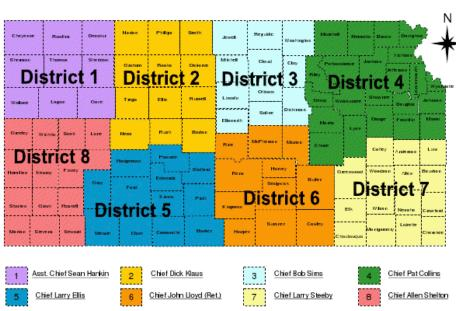


STATE APPLICATIONS

KANSAS

- 7-Districts
- 105-Counties

KANSAS STATE ASSOCIATION OF FIRE CHIEFS 2011-2012 DISTRICT MAP



President: Chief Robert McLemore || Vice President: Chief Brad Smith Secretary/Treasurer: Chief Bill Walker (Ret.) || Past President: Chief Jeff Hudson (Ret.)

Updated 01/31/2012



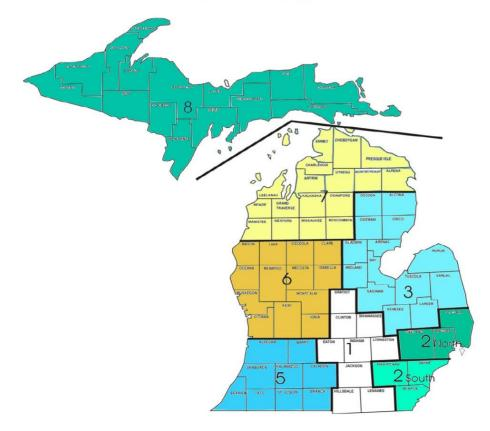




MICHIGAN

- 7-Regions
- 19-MABAS
 Divisions

MABAS - MI DIVISON MAP





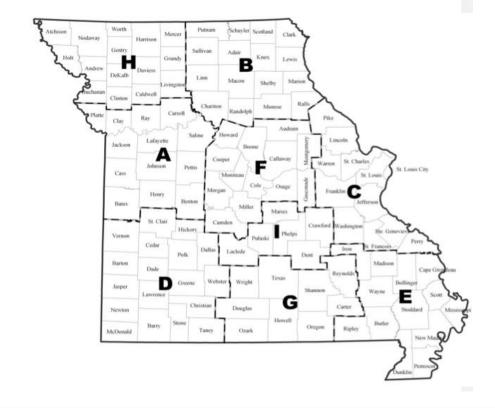




MISSOURI

- 9-Regions
- 114-Counties

MAP OF REGIONS







NORTH CAROLINA

- 3-Regions
- 100-Counties

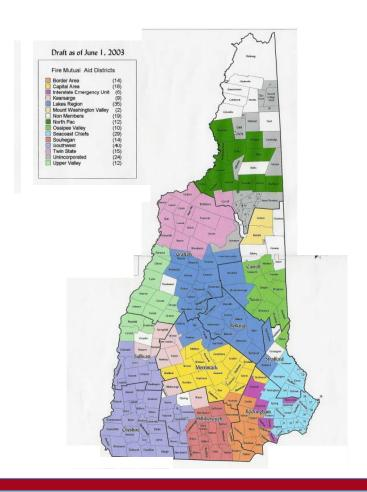






NEW HAMPSHIRE

14-Fire Mutual Aid Districts



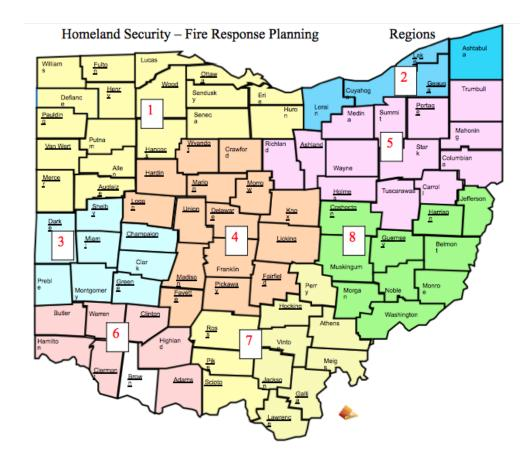






- 8-Regions
- 88-Counties

OHIO





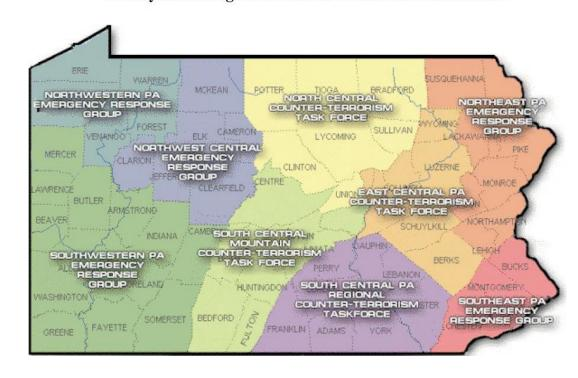




PENNSYLVANIA

- 3-Areas
- 9-Regions
- 66-Counties

Pennsylvania Regional Counter Terrorism Task Forces

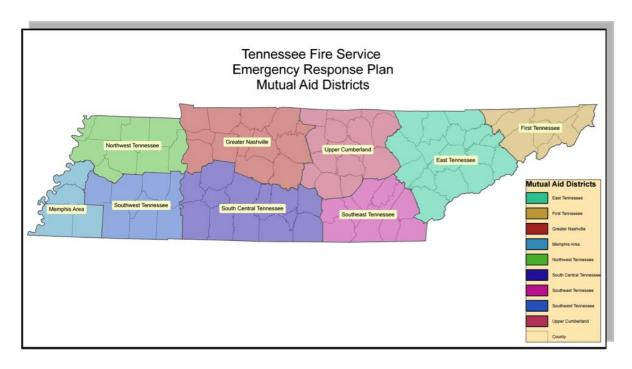






TENNESSEE

- 3-Regions
- 9-Districts
- 95- Counties





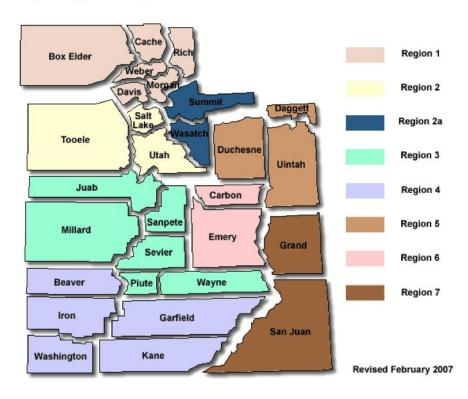




UTAH

Map of Regional Response Areas

- 7-Regions
- 29-Counties

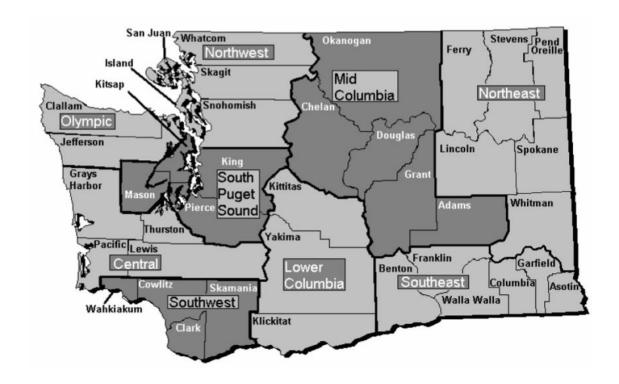






WASHINGTON

- 9-Regions
- 39-Counties







WISCONSIN

- 6-Regions
- 75-Counties or MABAS Divisions







NFDS-FEMA

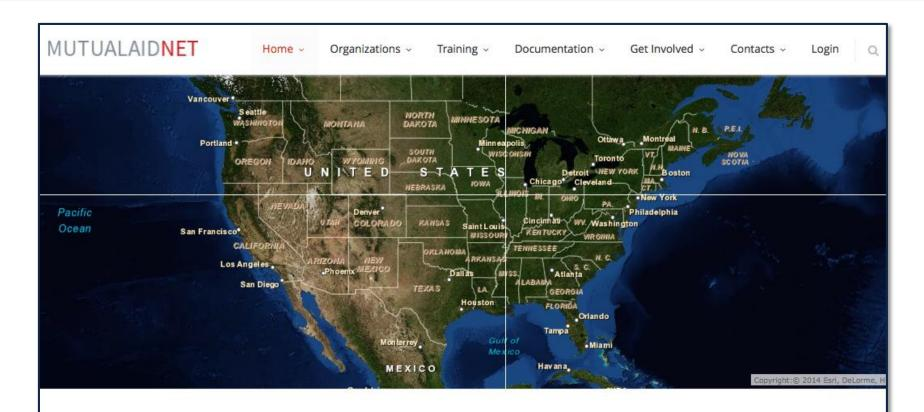
10-FEMA Regions







NEXT GENERATION





Access Current Activations

Lorem ipsum dolor sit amet, dolore eiusmod quis tempor incididunt ut et dolore Ut veniam unde nostrudlaboris. Sed unde omnis iste natus error sit voluptatem.



Generate Reports

Lorem ipsum dolor sit amet, dolore eiusmod quis tempor incididunt ut et dolore Ut veniam unde nostrudlaboris. Sed unde omnis iste natus error sit voluptatem.



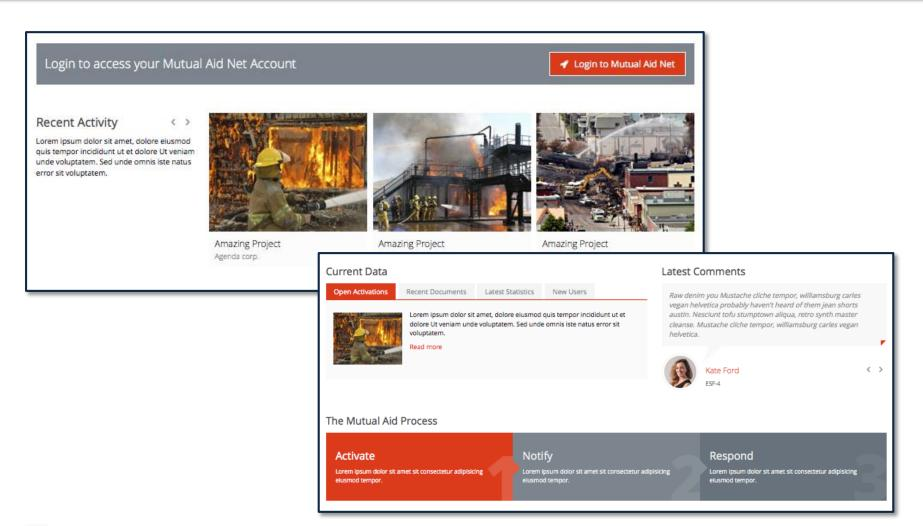
View Active Event Discussions

Lorem ipsum dolor sit amet, dolore eiusmod quis tempor incididunt ut et dolore Ut veniam unde nostrudlaboris. Sed unde omnis iste natus error sit voluptatem.





NEXT GENERATION







NEXT GENERATION

